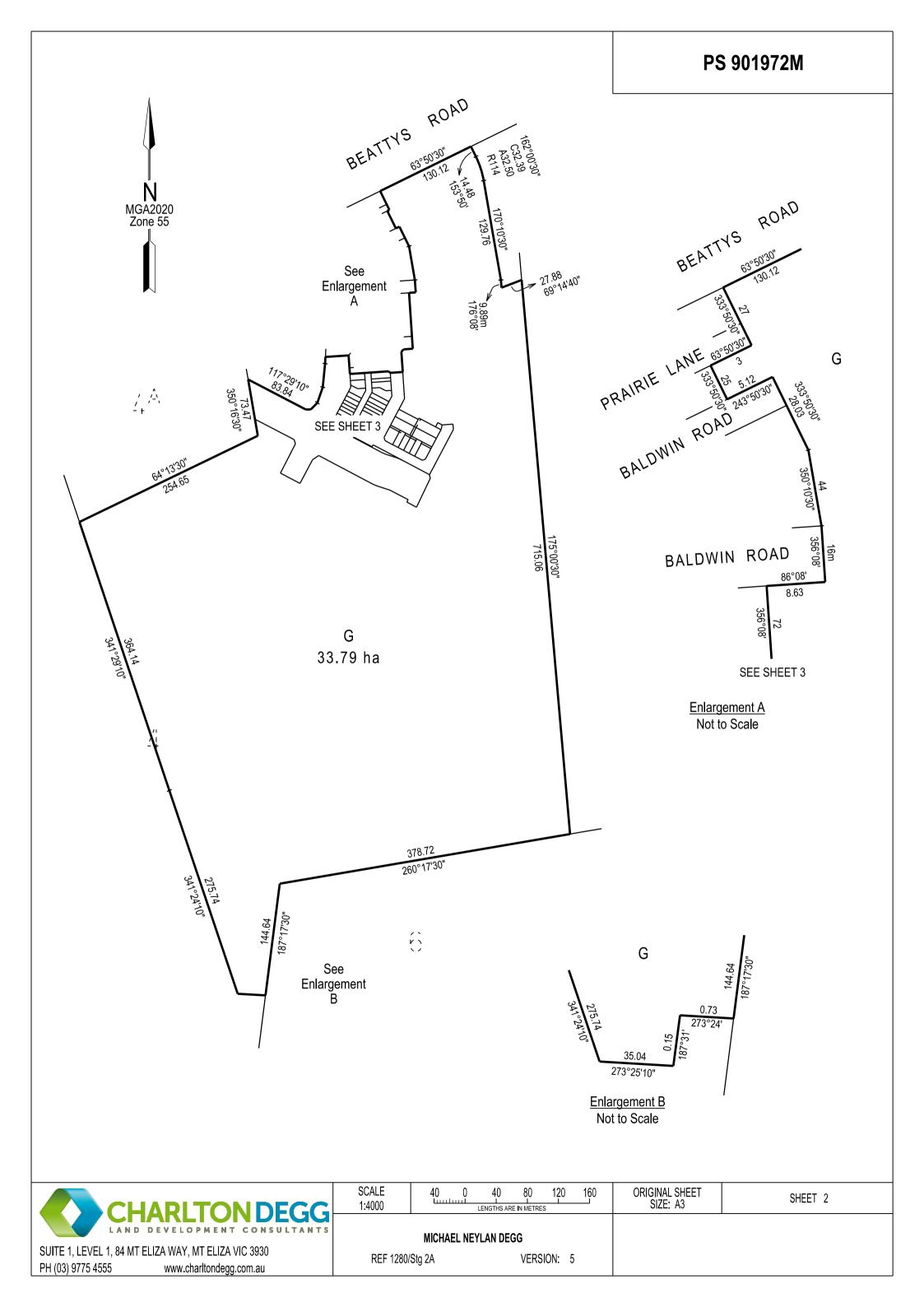
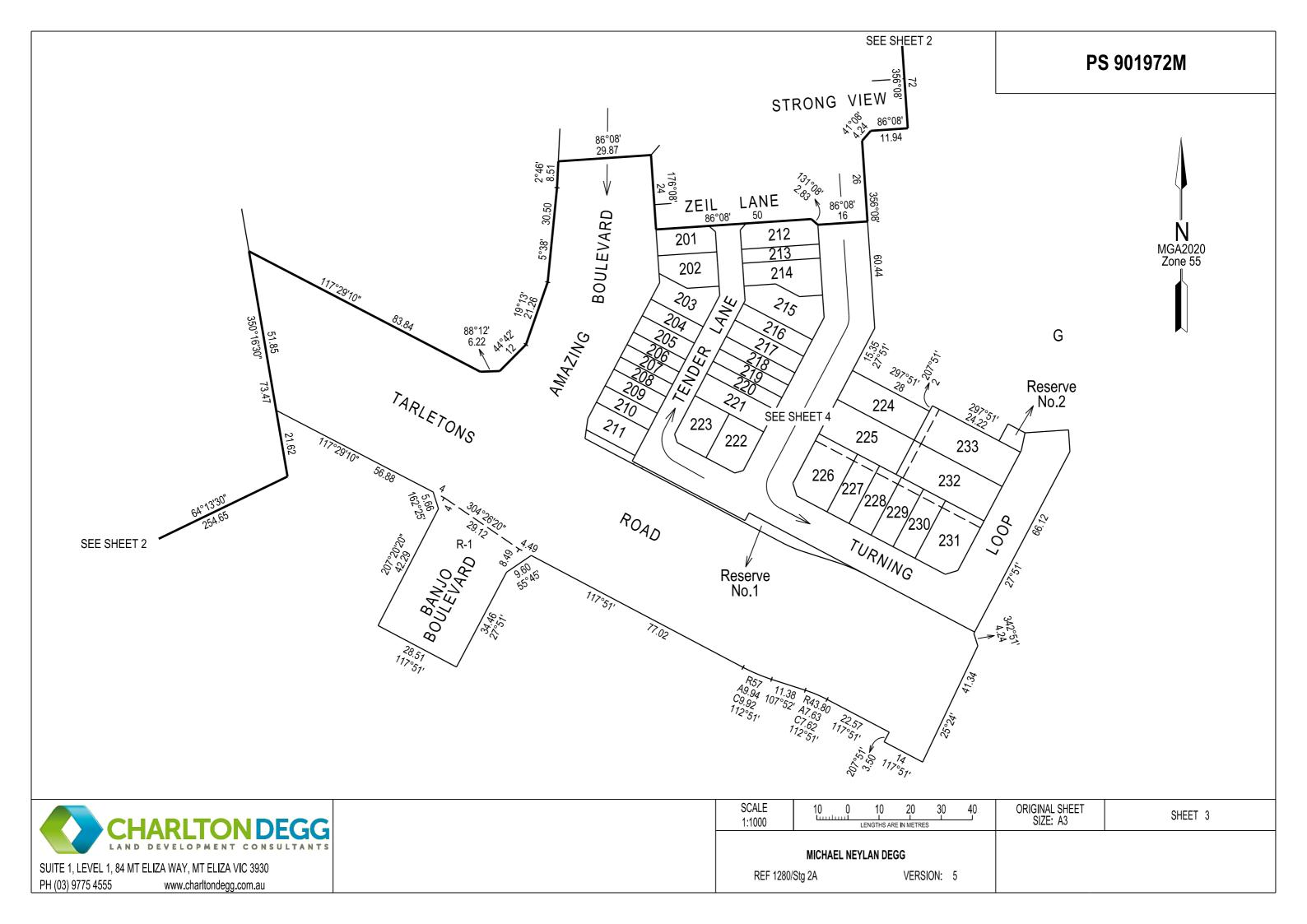
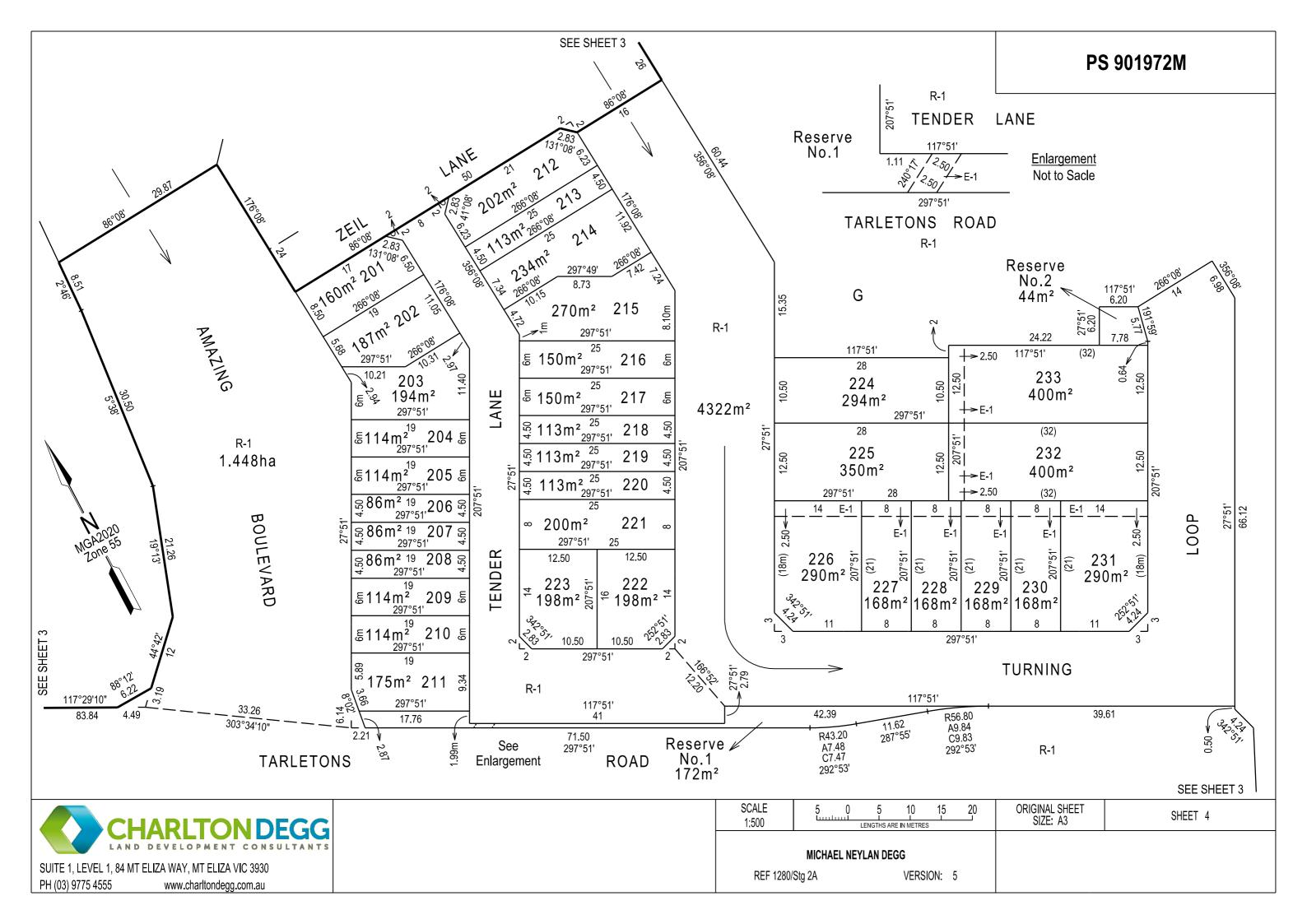
LV USE ONLY PLAN OF SUBDIVISION **PS 901972M EDITION LOCATION OF LAND** COUNCIL NAME: CITY OF MELTON PARISH: Maribyrnong TOWNSHIP: В SECTION: CROWN ALLOTMENT: 4 (Part) **CROWN PORTION:** TITLE REFERENCE: Vol. Fol. Lot F PS 847344S LAST PLAN REFERENCE: **POSTAL ADDRESS:** 365 - 413 Beattys Road Fraser Rise 3336 MGA2020 Co-ordinates (of approx centre of land in plan) **E** 297 660 **ZONE**: 55 **N** 5 824 520 **VESTING OF ROADS AND/OR RESERVES** NOTATIONS **IDENTIFIER** COUNCIL/BODY/PERSON Lots 1 to 200 (both inclusive) and lots A to F (both inclusive) have been omitted from this plan. Road R-1 City of Melton Reserve No. 1 City of Melton See Sheet 5 for Creation of Restrictions. Reserve No. 2 Jemena Electricity **NOTATIONS** Depth Limitation: 15.24 metres applies to all the land in this plan. Survey: This plan is/ie-net based on survey. Refer to PS 831898K. This survey has been connected to Kororoit permanent marks no(s) 17, 21, 52, 53 & 56. Westwood Place Estate: Development No.: 2A No. of Lots: 33 Staging: This is not a staged subdivision. Area: 2.519 ha Melways: 355 J3 Planning Permit No. PA2020/7014/1. EASEMENT INFORMATION Legend: A - Appurtenant Easement E - Encumbering Easement R - Encumbering Easement (Road) Pursuant to Section 12(2) Subdivision Act 1988, land formerly defined by Lot A in PS 831898K is affected by implied easements set apart in PS 831898K. Easement Width Purpose Land Benefited/In Favour Of Origin (Metres) Reference E-1 This Plan Greater Western Water Corporation See Diag. Sewerage ORIGINAL SHEET SIZE: A3 SURVEYORS FILE REF: 1280/Stg 2A VERSION: 5 SHEET 1 of 5 CHARLTON DEGG MICHAEL NEYLAN DEGG SUITE 1, LEVEL 1, 84 MT ELIZA WAY, MT ELIZA VIC 3930 www.charltondegg.com.au PH (03) 9775 4555







PS 901972M

CREATION OF RESTRICTION A

UPON REGISTRATION OF THIS PLAN THE FOLLOWING RESTRICTION IS TO BE CREATED.

LAND TO BENEFIT: Lots 201 to 233 (both inclusive).

LAND TO BURDEN: Lots 201 to 233 (both inclusive).

The registered proprietor or proprietors for the time being of any burdened lot must not build or permit to be built or remain on the lot any building other than a building which contains a plumbing system that is capable of being connected to a recycled water supply for toilet flushing and garden watering at a minimum (if such recycled water supply is made available to the lot) and a plumbing system which connects to the potable water supply made available to the lot.

CREATION OF RESTRICTION B

UPON REGISTRATION OF THIS PLAN THE FOLLOWING RESTRICTION IS TO BE CREATED.

LAND TO BENEFIT: Relevant abutting lots (i.e lots in this plan with a common boundary with the relevant burdened lot).

LAND TO BURDEN: Lots 201 to 224 (both inclusive) and 226 to 231 (both inclusive).

The registered proprietor or proprietors for the time being of any burdened lot on the Plan of Subdivision noted above as a lot subject to the "Small Lot Housing Code" must not build or permit to be built or remain on the lot any building or structure that has not been constructed in accordance with the "Small Lot Housing Code (Type A or Type B)" unless such construction is in accordance with a planning permit granted to construct a dwelling on the lot.

This restriction shall cease to have effect on the burdened lot after the issue of a certificate of occupancy for the whole of a dwelling on the burdened lot provided that the whole of the dwelling complies with the Small Lot Housing Code for Type A or Type B allotments.

CREATION OF RESTRICTION C

UPON REGISTRATION OF THIS PLAN THE FOLLOWING RESTRICTION IS TO BE CREATED.

LAND TO BENEFIT: Lots 201 to 233 (both inclusive).

LAND TO BURDEN: Lots 201 to 233 (both inclusive).

The registered proprietor or proprietors for the time being for any burdened lot on this plan:

- must not build or permit to be built or remain on the lot or any part of it any building other than a building which has been constructed in accordance with the approved Memorandum of Common Provisions (MCP) registered in the dealing No.AAAA without the prior written consent of the Responsible Authority. The provisions of the said MCP are incorporated into this restriction;
- 2. Must not make an application to amend a building envelope unless such an amendment and any criteria or matters which must be considered by the Responsible Authority in deciding on such an amendment are to the satisfaction of the Responsible Authority; and
- 3. Must not erect any building on a lot unless the plans for such a building are endorsed by the Westwood Design Assessment Committee (WDAC) prior to the issue of a building permit.

This restriction will cease to affect any of the burdened lots 10 years after registration of this plan.

CREATION OF RESTRICTION D

UPON REGISTRATION OF THIS PLAN THE FOLLOWING RESTRICTION IS TO BE CREATED.

LAND TO BENEFIT: Lots 201 to 233 (both inclusive).

LAND TO BURDEN: Lots 201 to 221 (both inclusive).

The registered proprietor or proprietors for the time being of a burdened lot to which this restriction applies shall not construct or extend any dwelling or allow the construction or extension of any dwelling other than a double storey dwelling.

This restriction will cease to affect any of the burdened lots 10 years after registration of this plan.



www.charltondegg.com.au

PH (03) 9775 4555

ORIGINAL SHEET SIZE: A3 SHEET 5